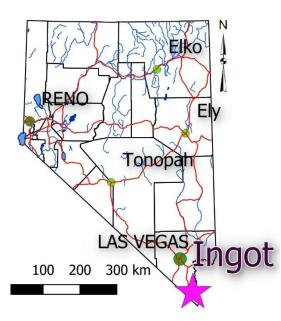


- Low-sulfidation quartz veins
- Samples up to **585 g/t Ag** with 7 of 15 samples returning greater than 100 g/t Ag.
- Road accessible on BLM land in Clark County.

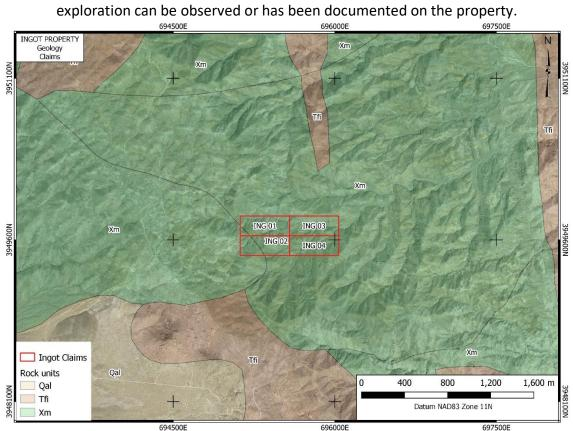


LOCATION & ACCESS

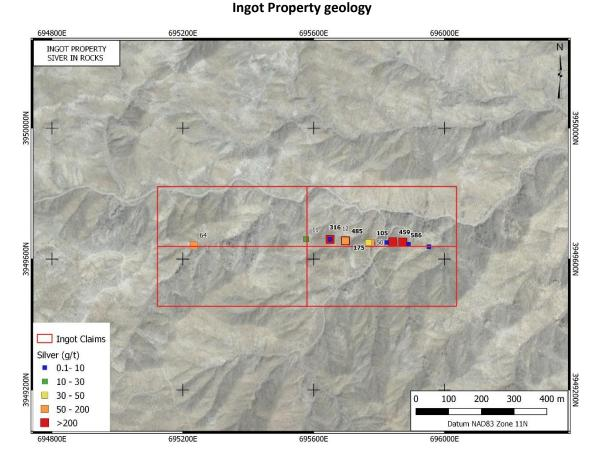
The Ingot Property is centred at 35^o 40' N 114^o 50.4' W in Clark County. It is 55 km SE of Las Vegas and 24 km NE of Searchlight. The property is accessible by 4WD trails branching from the Route 95 10.7 km west of the property. The property consists of 4 Federal lode claims staked in Section 21, Township 26S, Range 64E on BLM land. There are no special surface land use restrictions on these lands.

EXPLORATION HISTORY

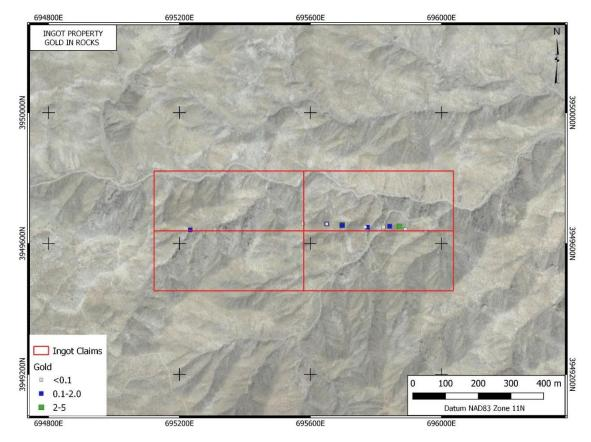
The Oro Plata (Belmont-Phoenix) developed as part of the Colorad-Eldorado mining district first discovered in 1861. Mining on the property likely occurred intermittently until the 1970's. No evidence of modern



696000E



Silver in Rock Samples



Gold in Rock Samples



GEOLOGY & ECONOMIC MINERALIZATION

The property is underlain by Precambrian metasediments and Tertiary felsic volcanics. Silver occurs in low sulphidation quartz veins, mined at a small scale at several locations on the property. Initial grab and chip sampling by Silver Range returned up to **585 g/t Ag** with 7 of 15 samples returning greater than 100 g/t Ag.

PROPOSED EXPLORATION PROGRAM

Silver Range intends to conduct geological mapping, sampling and soil geochemical surveys on the Ingot Property to define the extent of the system.

THIS PROPERTY IS AVAILABLE FOR OPTION OR JOINT-VENTURE.

Mike Power President & CEO mpower@silverrangeresources.com 702-972-7496